

ANYWHERE tools to support more efficient response through activation of self-protection FRMPs (Flood Directive)



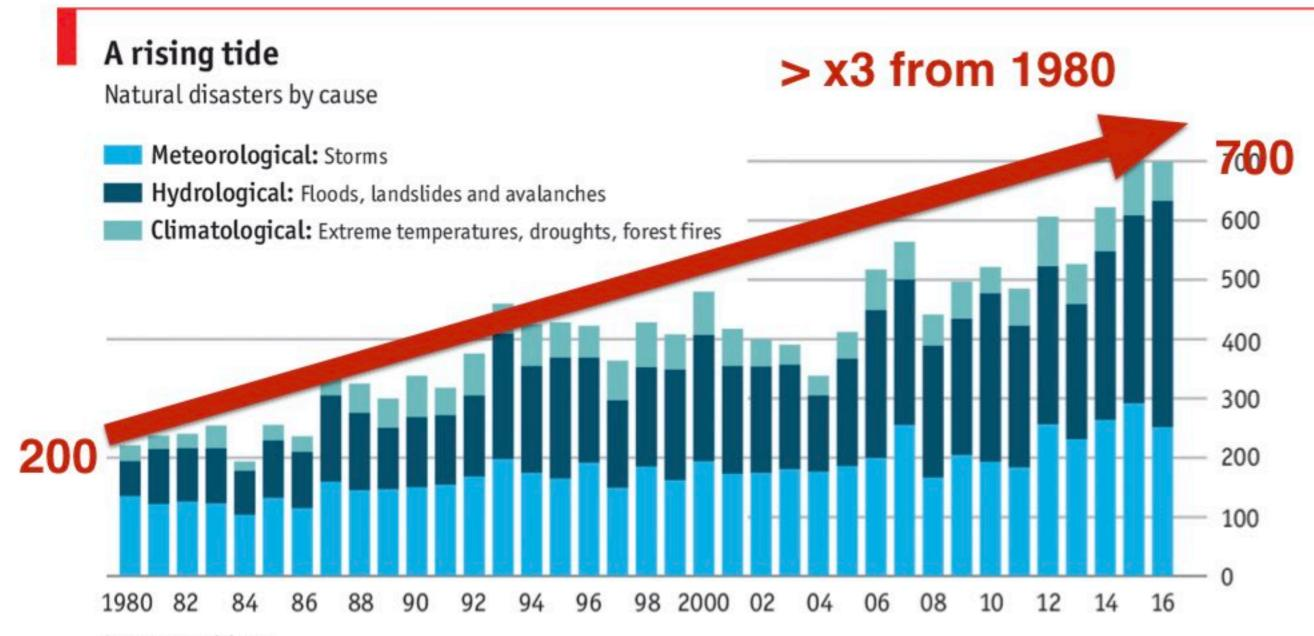








Storms and Floods: challenges for a better management in a changing environment



Source: Munich Re

How to support EMCs?



CHANGE OF PARADIGM: From RE-ACTIVE to PRO-ACTIVE RESPONSE

Advanced detection and response

Translate best adapted
METEOROLOGICAL
FORECASTS into IMPACT
FORECASTS

Connect them to the local needs to SUPPORT DECISION MAKING in EMERGENCY COMMAND CENTRES

How to support EMCs?



Translate best adapted
METEOROLOGICAL
FORECASTS into IMPACT
FORECASTS

Multi Hazard Early Warning System MH-EWS products



















MULTI-HAZARD EARLY WARNING SYSTEM



A4EU OPERATIONAL PLATFORM

Harness the por

www.anywhere-h2020.eu/catalogue

reness toolkit, Designed and

Eiret Decemendere



Main Products Directory Multi-Hazard EWS Contact

Weather-induced Forest Fires

Storm surges Snowfall



Accumulated rainfall forecasts



Most probable precipitation type





Radar-based rainfall accumulation forecasts



Wind gust probability



Flash flood impact forecast



Probabilistic river flood hazard forecasts.





Burned area



Rate of spread



Duff Moisture Code





Initial Spread Index



Drought in soil moisture



Drought in groundwater



Deterministic gust forecast



Storm surge sea level



Safe Corridor Width



Daily total precipitation





Radar-based rainfall accumulation probability



Average daily temperature



Landslide and debris flow hazard



Simulated snow accumulation





Fire Danger early warning



Fire Weather Index



Drought Code





Drought in precipitation



Drought in runoff



European air quality forecasts



Wind gust probability



Storm surge inundation hazard



Deterministic snow and hoar load



Extreme Forecast Index



Probability of precipitation type



Deterministic gust forecast



Flash flood hazard forecasts



River flood impact forecasts



Simulated soil moisture



Fire Danger Index



Build Up Index



Fine Fuel Moisture Code



Drought in precipitationevapotranspiration



Drought in discharge



Heatwaye Index (UTCI)



Convective storms



Storm surge hazard level





Translate best adapted METEOROLOGICAL FORECASTS into IMPACT **FORECASTS**

> Multi Hazard Early Warning System MH-EWS products







How we can support decision making at operational control centers during flood emergencies?







Riverine Floods (Coastal too):

- LONG time responses (days)
- We know WHERE
 - Mapping of risk can be done
 - Defence and structural measures are possible
 - PLANNING is CRUCIAL

- We know WHAT TO DO
 - River restauration
 - Floodplain recuperation
 - EVACUATION can be done

Flash and Pluvial Floods:

- SHORT time responses (several I/4 h)
- Can be ANYWHERE
 - Probability increasing with CC + increase of HEAVY RAINS + increase of URBANIZATION
 - Structural measures are out of question
 - O REAL-TIME MANAGEMENT of the RESPONSE is CRUCIAL
- We DON'T KNOW what to do! Need of a NEW PARADIGM
 - CITIZENS involvement
 - SELF-PROTECTION Flood
 Risk Management Plans

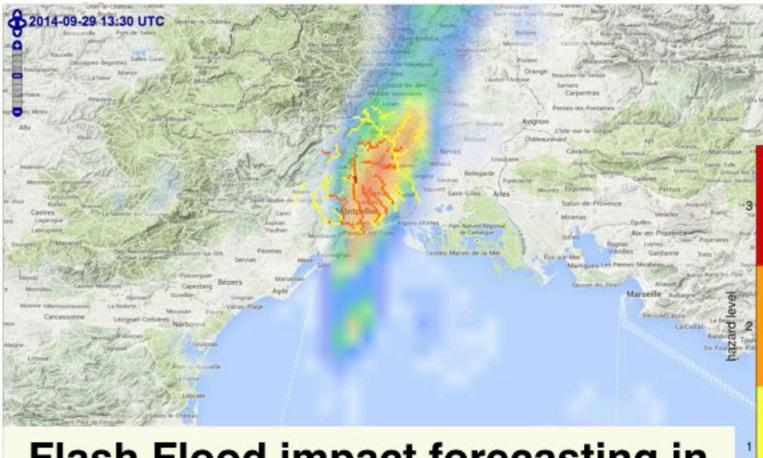
How to support EMCs?



Translate best adapted
METEOROLOGICAL
FORECASTS into IMPACT
FORECASTS



Forecasting impacts: Flash Flood Impacts



Flash Flood impact forecasting in any 1-km² of EU with 2h anticipation

At 1km over the entire EU, at 200m in pilot sites


FF-EWS CONCEPT First developed in Catalonia for the Water Agency and OPERATIONAL SINCE 2006



Català Castellano English



OPERATIONAL CENTER Catalonian Water Agency





Dades d'avui

Pluja

Mapa d'avisos

Històrics

88







Mapa d'avisos

Detecció d'indrets on cal posar-hi una atenció especial.

Avisos Hidrològics

Aigua acumulada

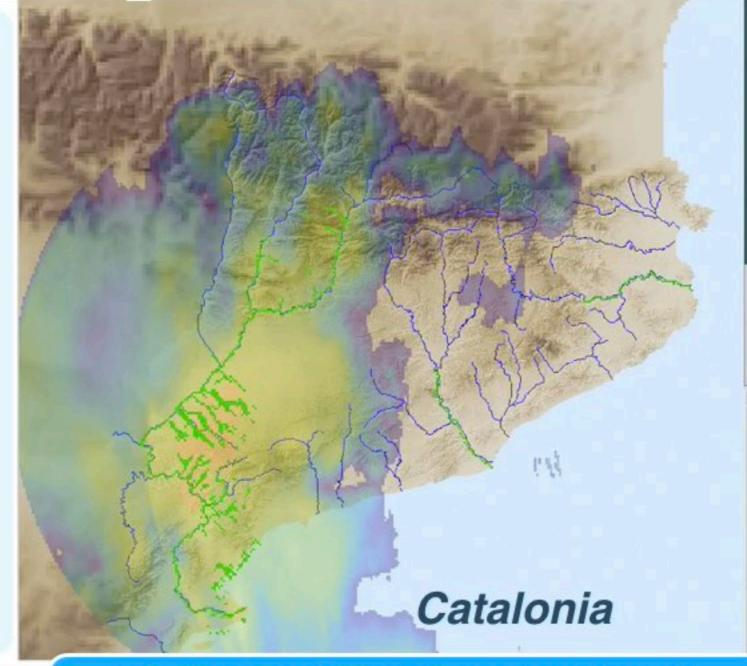
Algua al riu

Avisos Meteorològics

Avisos (SMC)

Estat Hidrologia:

Precaució





CRAHI

2006: FF-EWS operational at Water Agency of Catalonia 2009-2012




2012

EPIC (now ERIC)

Index of Flash Flood Hazard into EUROPEAN FLOOD AWARENESS SYSTEM (EFAS)

2012-2017









Hazard Assessment based on Rainfall



Eur Coordinator:

Stakeholde Coore

Civil Protection

Prevention & Preparedness Projects



European Demonstration of a rainfall and

lightni



Prevention & Preparedness Projects




Integrating a European Rainfall-InduCed Hazard Assessment system (ERICHA)



http://www.ericha.eu





Stakeholders:











2017

Flash Flood Hazard Warning BASED ON OPERA DATA into EFAS **ERICHA**

BASED ON NWP

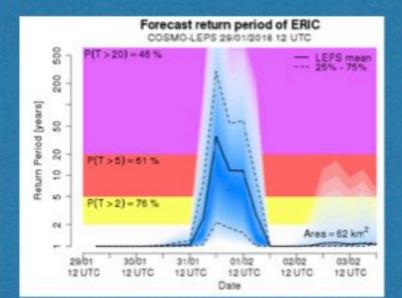
BASED ON RAI

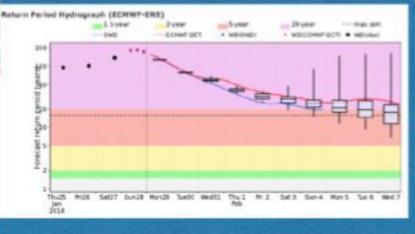
EUROPEAN FLOOD AWARENESS SYSTEM (EFAS)

FROM 72h to 6h ahead NWP forecasts FFAS





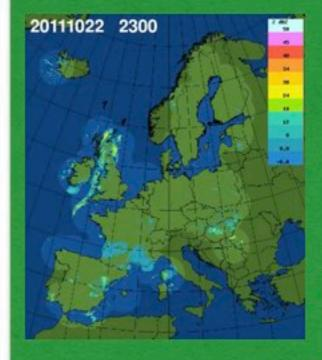




EFFS

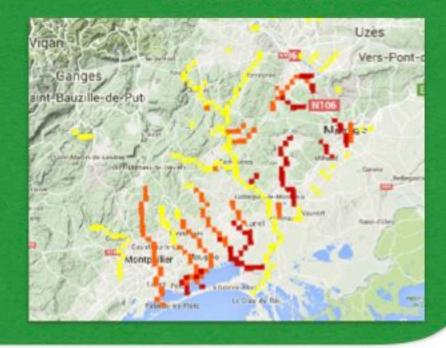


FROM 6h to 2h ahead RADAR BASED Nowcasting



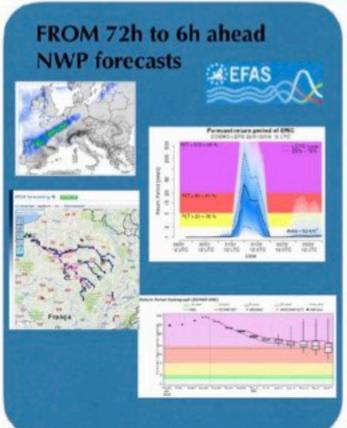


ERICHA FLASH FLOOD INDICATOR



MULTI HAZARD EARLY WARNING SYSTEM

EUROPEAN FLOOD AWARENESS SYSTEM (EFAS)





@ 200 m resolution







SELF-PROTECTION FRMPs
Citizens / Activities

ANYWHERE A4EU capabilities



Integrate IMPACT FORECASTS with local layers to SUPPORT **DECISION MAKING in EMERGENCY COMMAND CENTRES**



112 calls and Last 30 min crowdsourcing

EU Flood Directive Risk Maps





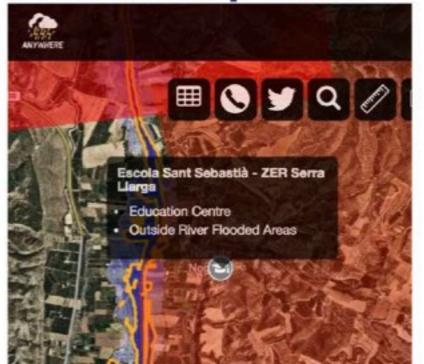
Meteorological **Forecasting**

Automatic activation of critical points

112 Calls

(30, 601 min

(60, 90] min



Local sensors



ANYWHERE A4EU capabilities



Integrate IMPACT FORECASTS with local layers to SUPPORT **DECISION MAKING in EMERGENCY COMMAND CENTRES**



112 calls and Last 30 min crowdsourcing

EU Flood Directive Risk Maps



Vulnerability Maps

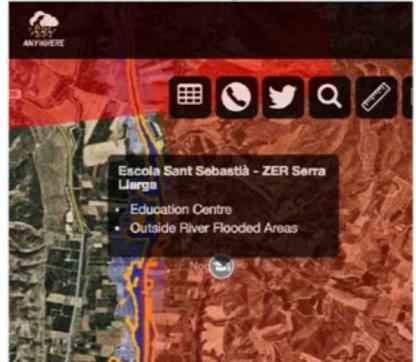


Automatic activation of critical points

112 Calls

(30, 601 min

(60, 90] min



Local sensors



ANYWHERE A4EU capabilities



Integrate IMPACT
FORECASTS with local
layers to SUPPORT
DECISION MAKING in
EMERGENCY COMMAND
CENTRES



Meteorological Forecasting

Vulnerability Maps

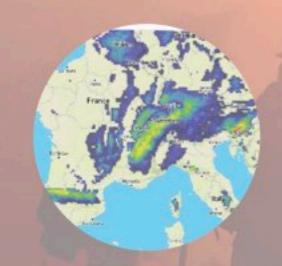


From EU scale to BUILDING scale

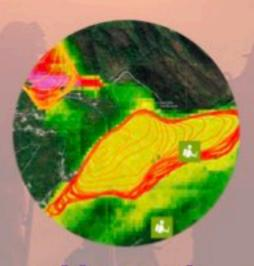
KEY TOOL For Flood Risk Management Plans in the EU FLOOD DIRECTIVE




The ANYWHERE approach based on impact forecasting represents a disruptive innovation in the field of the climatic emergencies operational management



Meteorological forecasts



Hazard forecasts



Impact forecasts



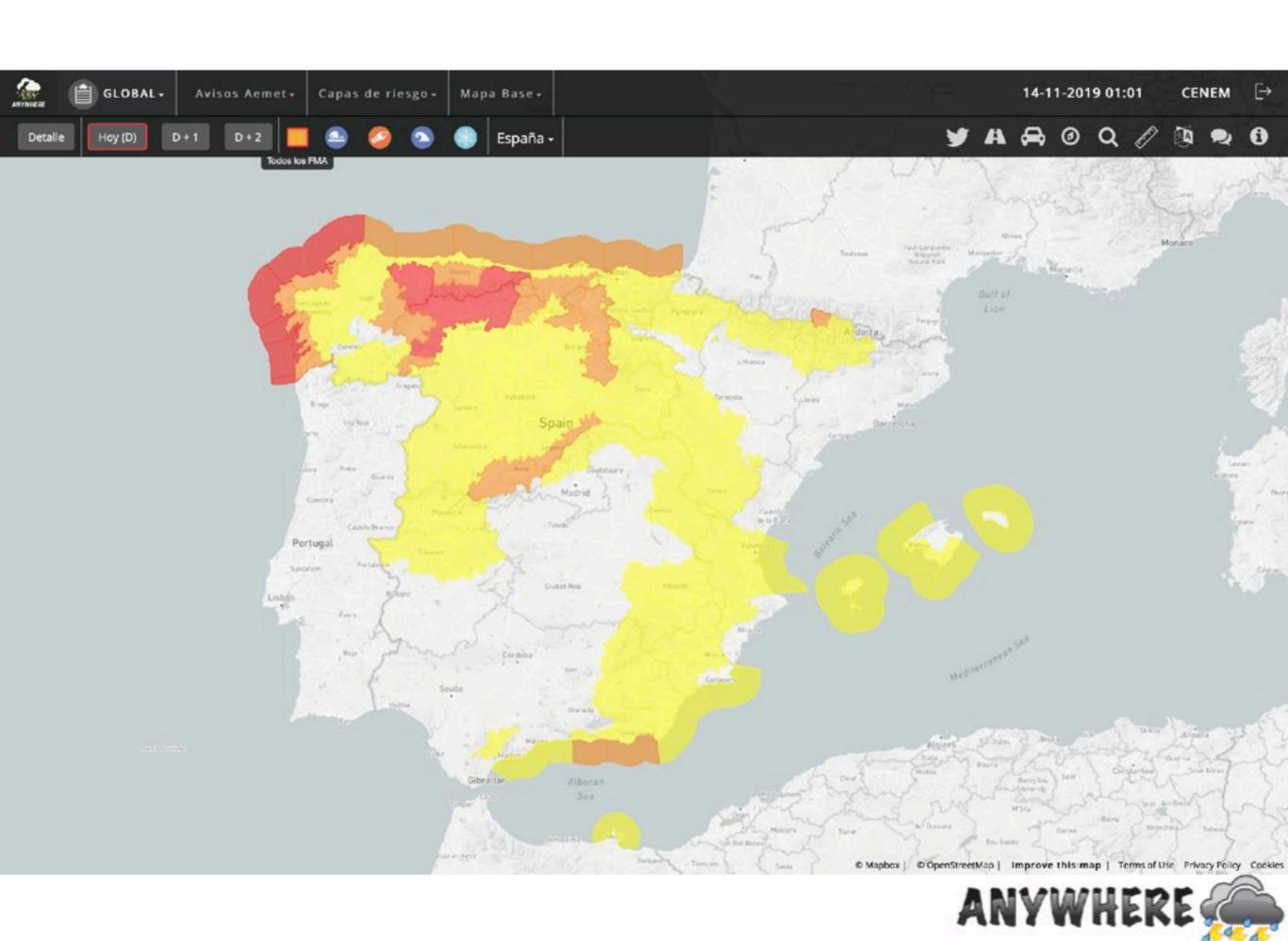
decisions

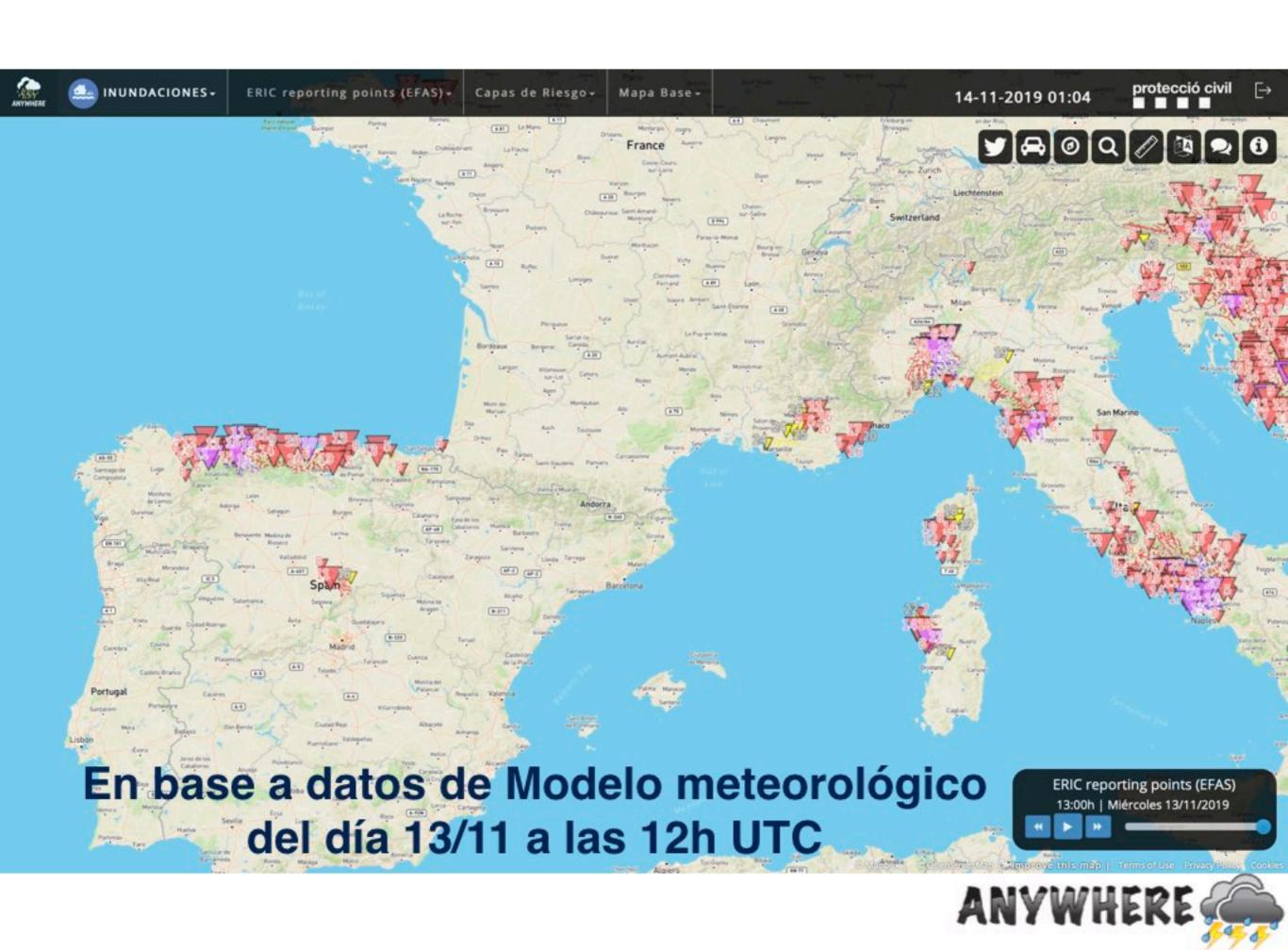


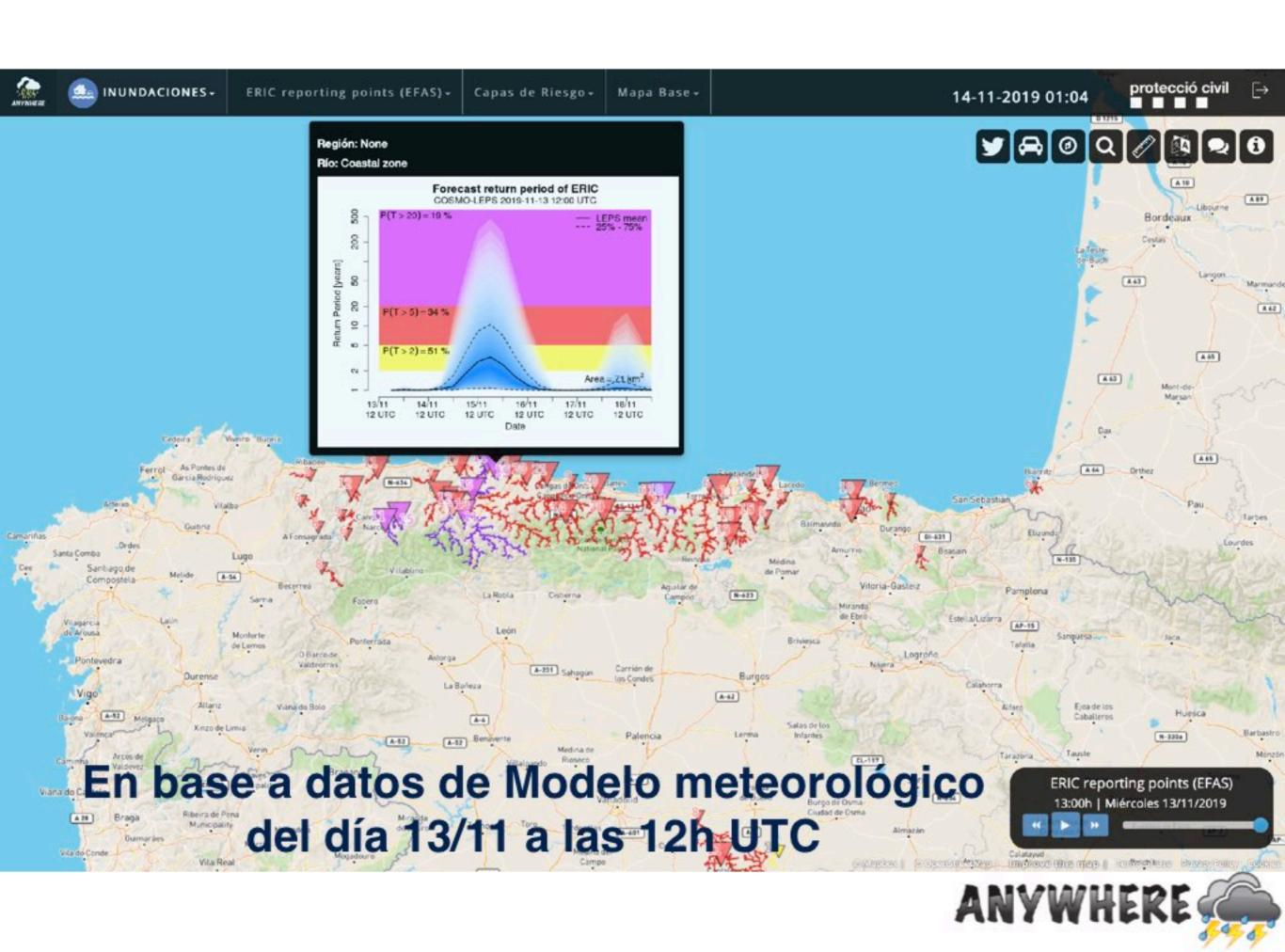
Operational solutions

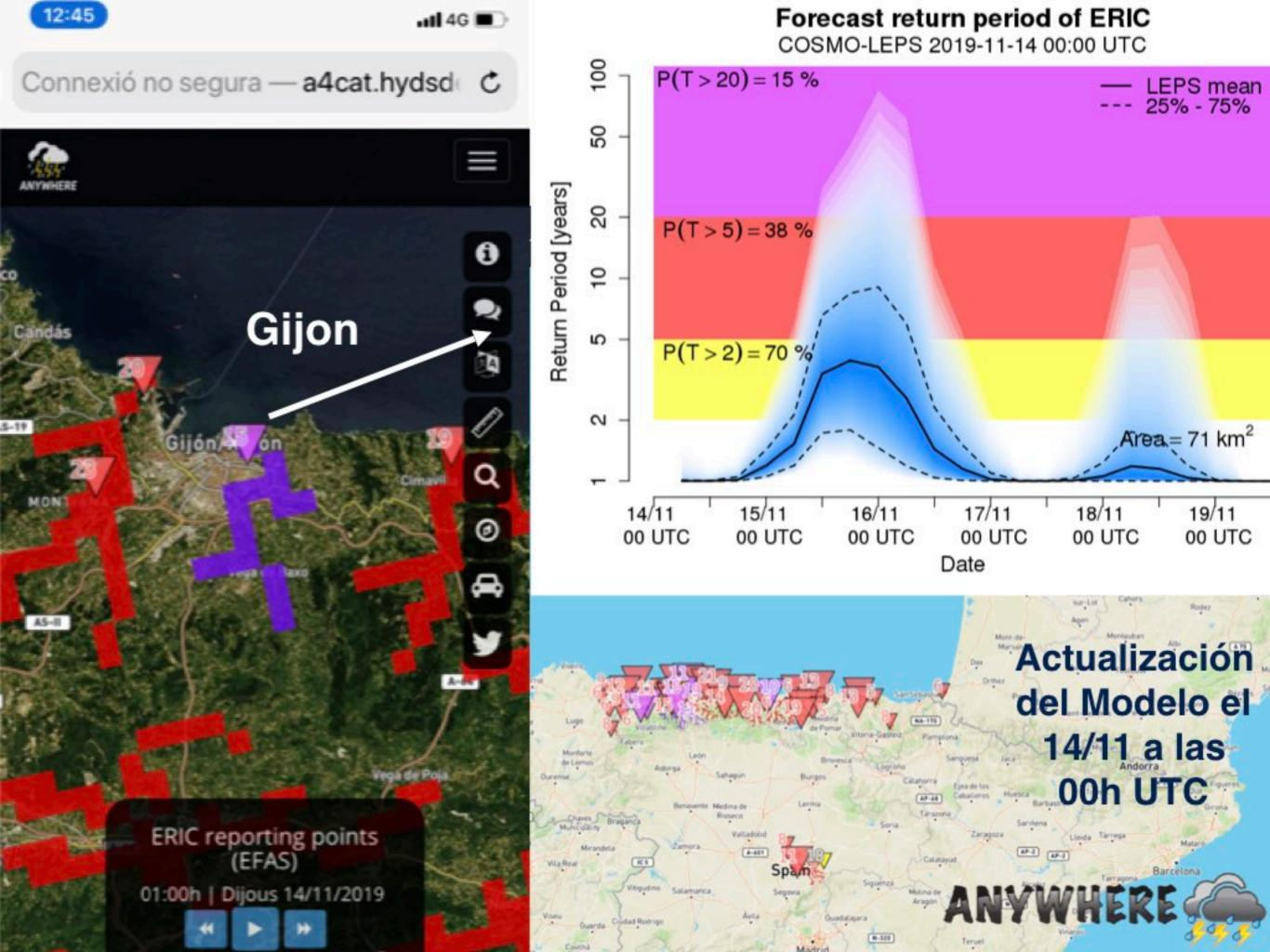


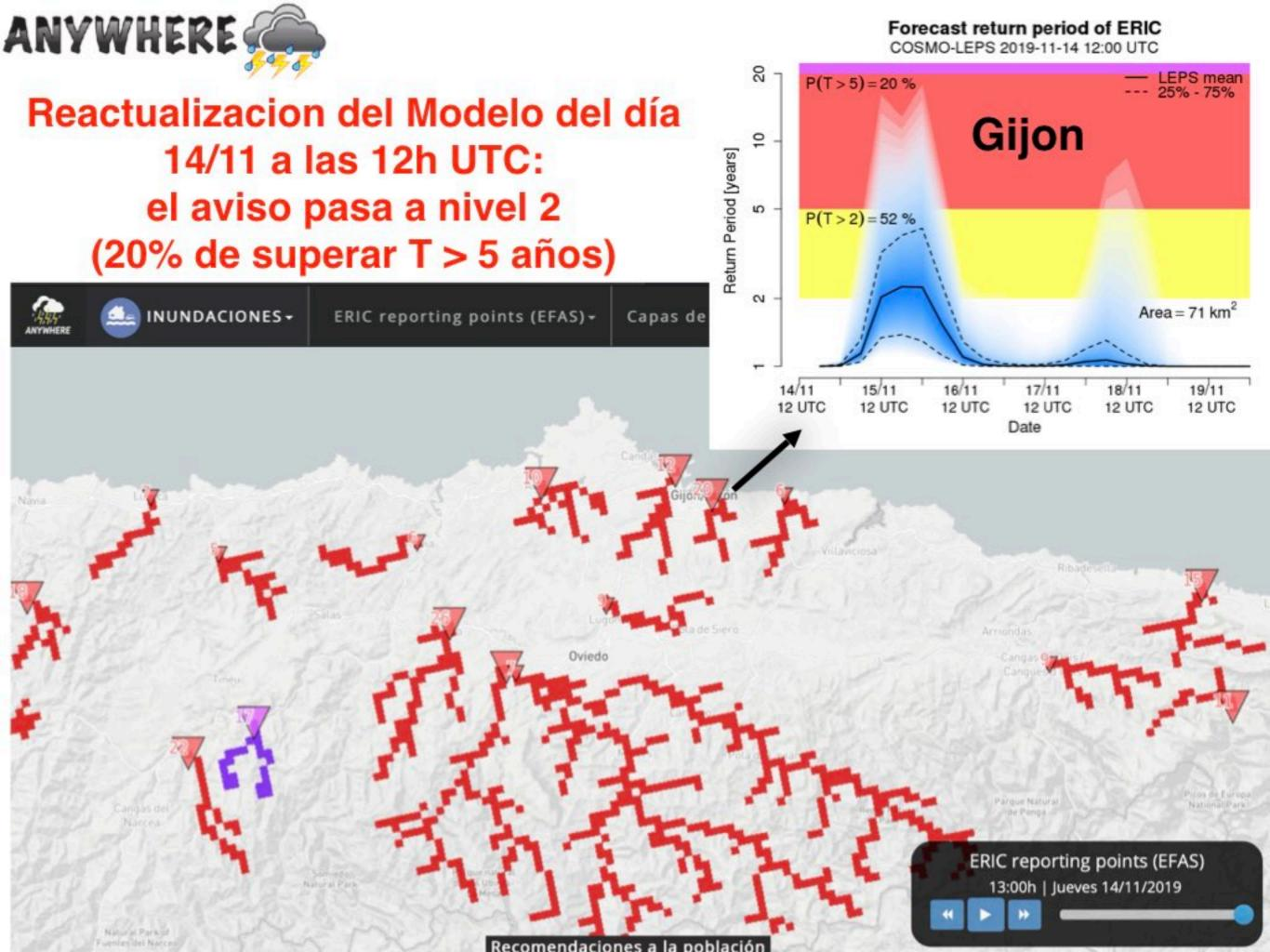










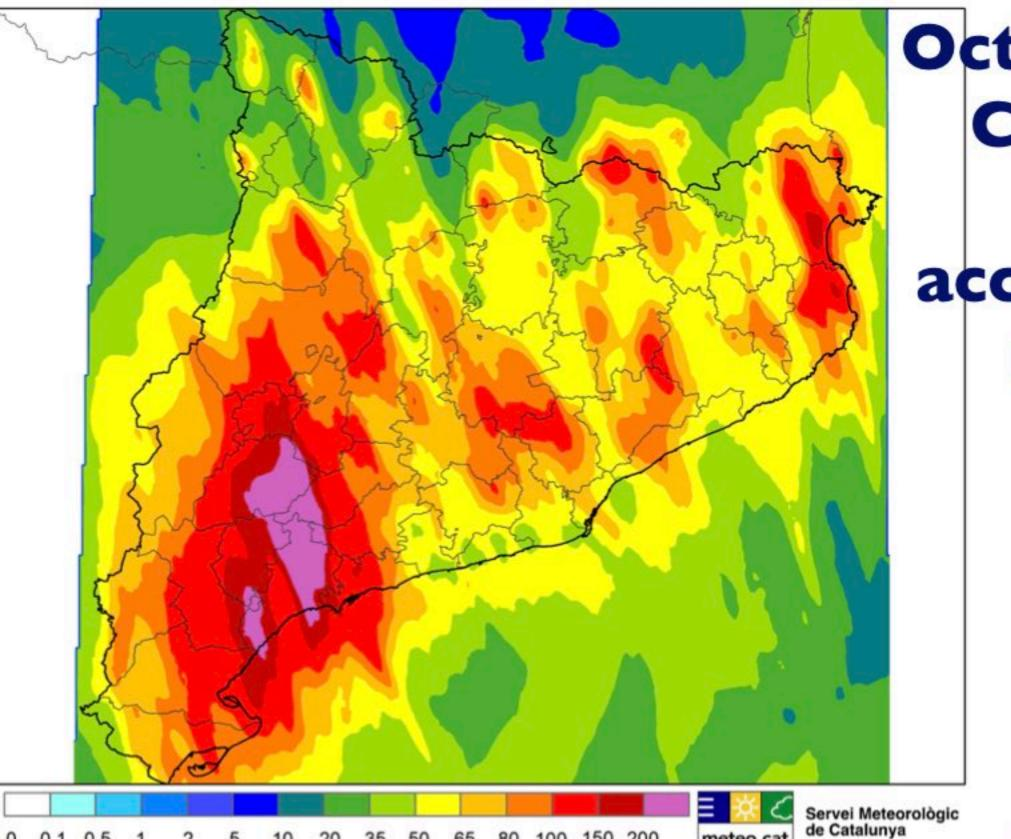


Estimació de la precipitació acumulada (mm) 22 i 23 d'octubre de 2019 (fins a les 6h)

S'obté combinant les dades dels radars de la XRAD i dels pluviòmetres de la XEMA

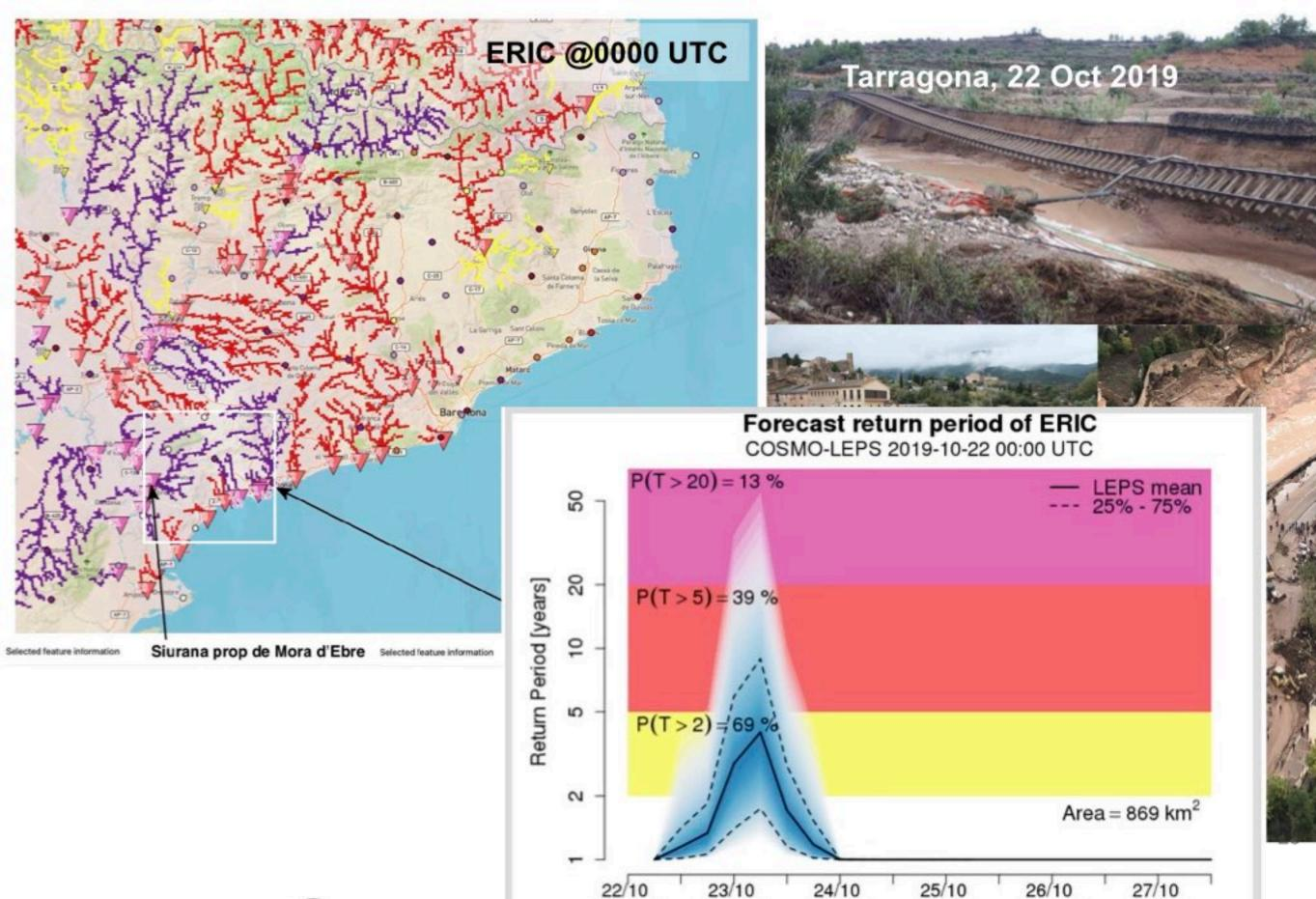
October 2019 Catalonia **Event** accumulated rainfall

22-23



meteo.cat





00 UTC

00 UTC

00 UTC

00 UTC

Date

00 UTC

00 UTC



22 October 2019 Flash Flood ANYWHERE Warnings: ERIC (available at 10h) and ERICHA (orange warning issued at 20h45, Ih30 in advance) Montmell T-701 Vila-rodona PICAMOIXONS Albarca AP-2 C-51 Lloreng C-242 Valls Rodonyà La Bisbal del Puigpelat Pened Penedès Masllorenc Montferri de Mon T-704 Santa 0 l'Albiol el Milà Nulles Vilabella Albinyana Arboli Vallmoll T-204 T-702 Salomó Renau el Rourell Bonastre el Vendrell Vitella Baixa del cemp Vespella de Gaià la Secuita Almoster Gratallo el Morell Porrera Castellvell la Nou de Gaià del Camp N-420 els Pallaresos La Riera de Gaià Riudecols anumunt Pradell de GAUDI Constant edembarra Duesaigües Falset BOSCOS DE AP-7 Fontaubella La Canonja Vilanova d'Escornalbou Colldeiou Mont-roig Llaberia del Camp Pratdip ANYWHERE



22 Oct 2019 @22:15

Montblanc (riu)

Tipus: aforament

Xarxa: ACA

Coordenades: 347766 4580851 31T

Codi Estació: 430862-001

Riu: RIU FRANCOLÍ

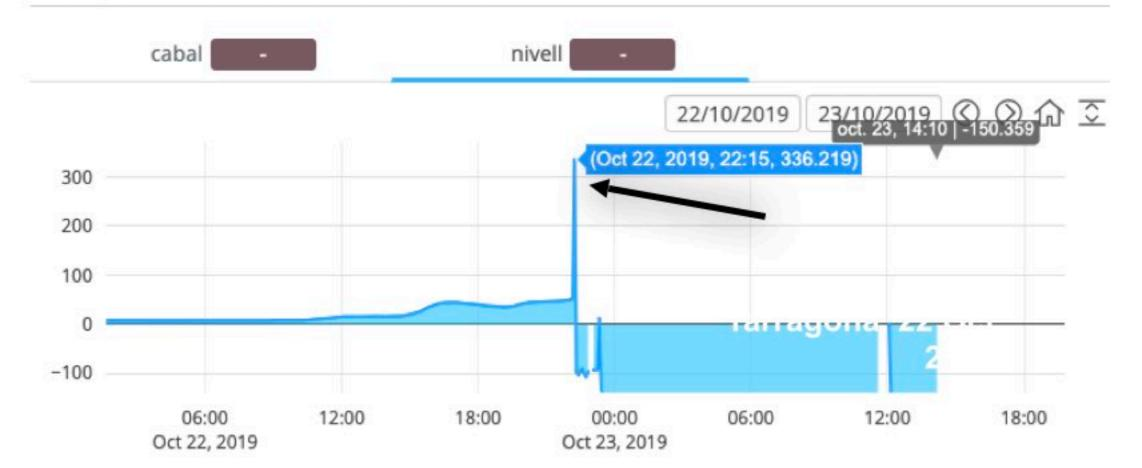
Municipi: MONTBLANC

Comarca: CONCA DE BARBERÀ

Conca: EL FRANCOLÍ



Gràfiques - dissabte 26, octubre 2019



9 October 2018 Mallorca Event

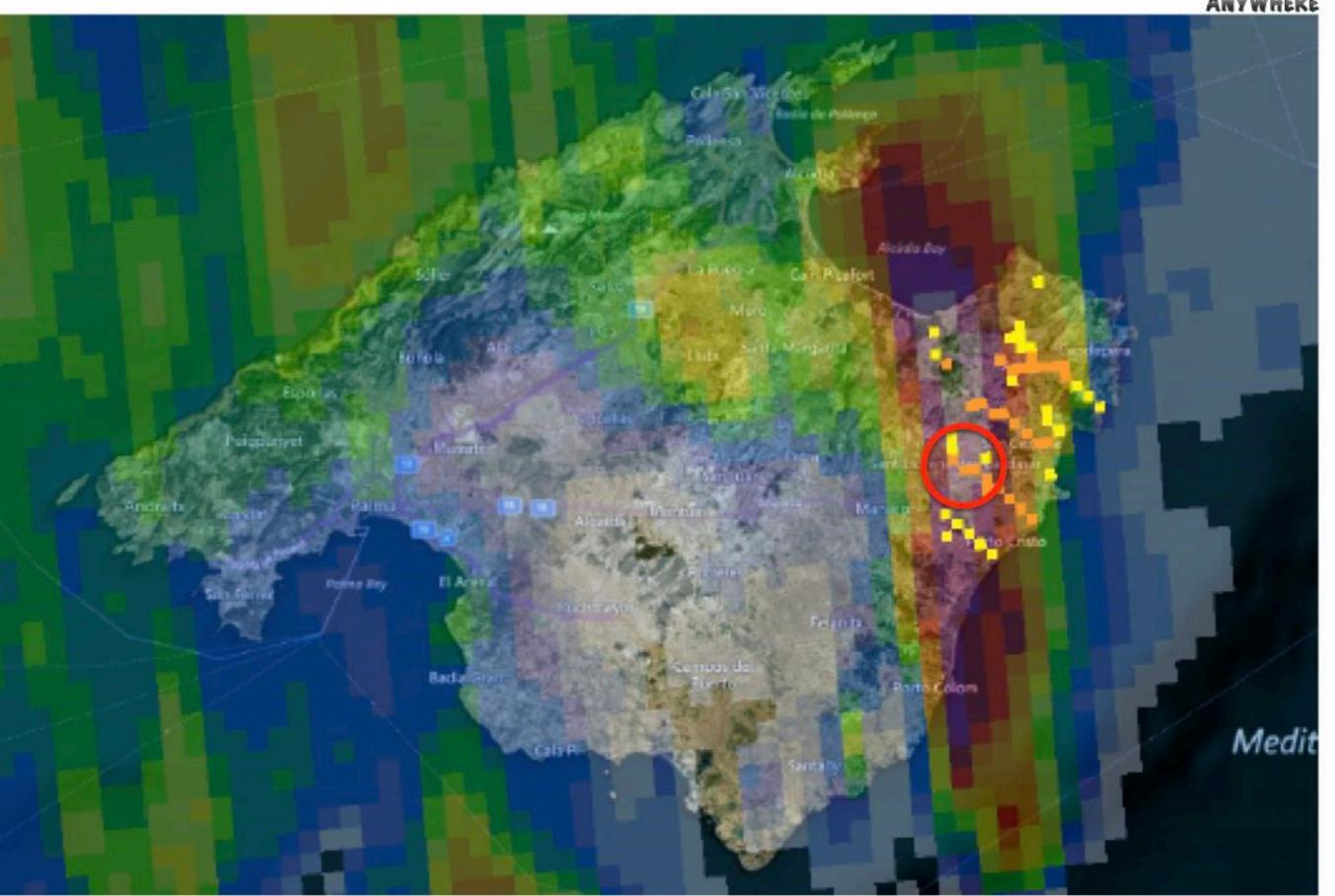
Heavy rainfall (>200 mm in few hors) caused flash floods, mainly in the village of Sant Llorenç des Cardassar.

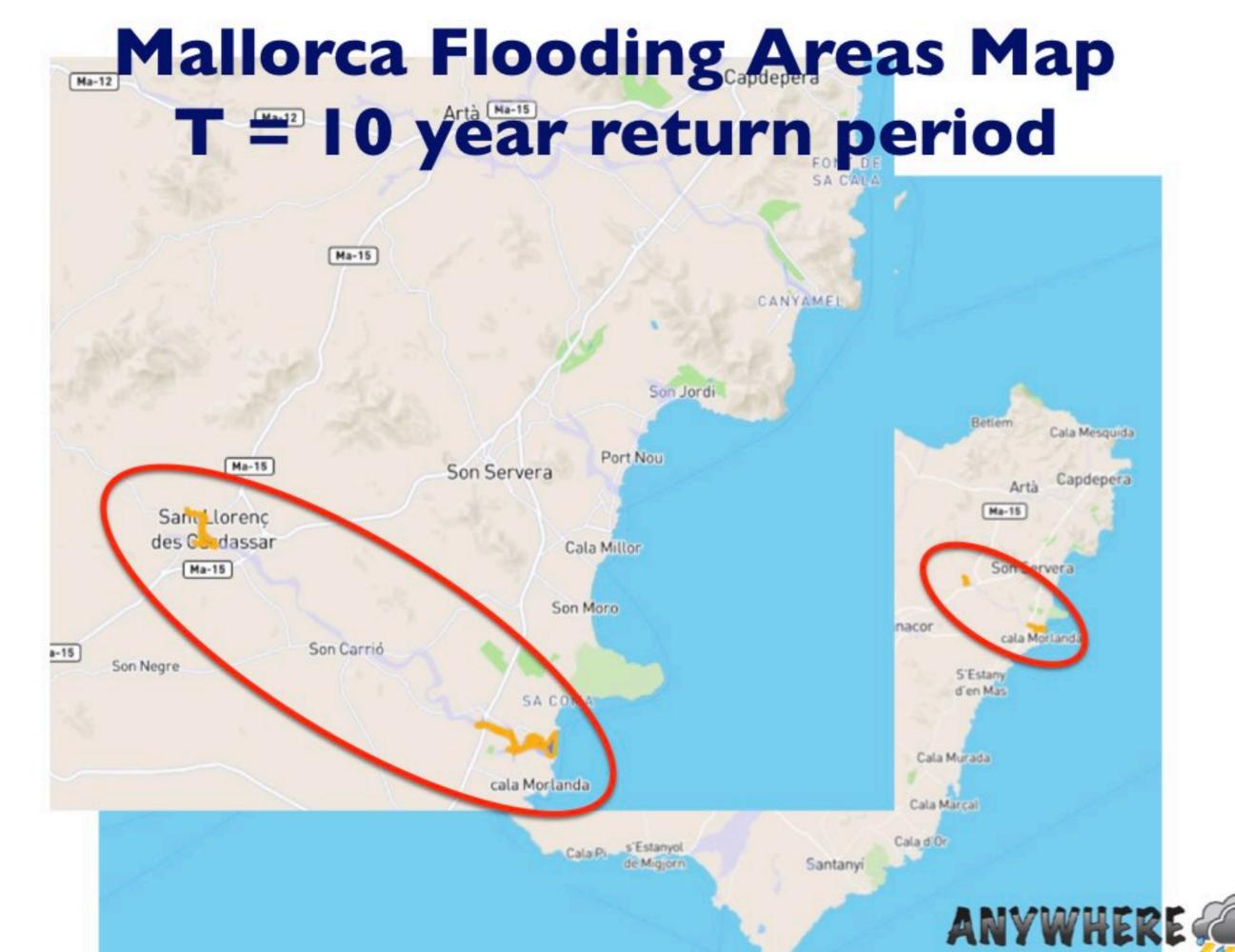
13 fatalities, 600 residential houses affecte, over 90 M€ in damages

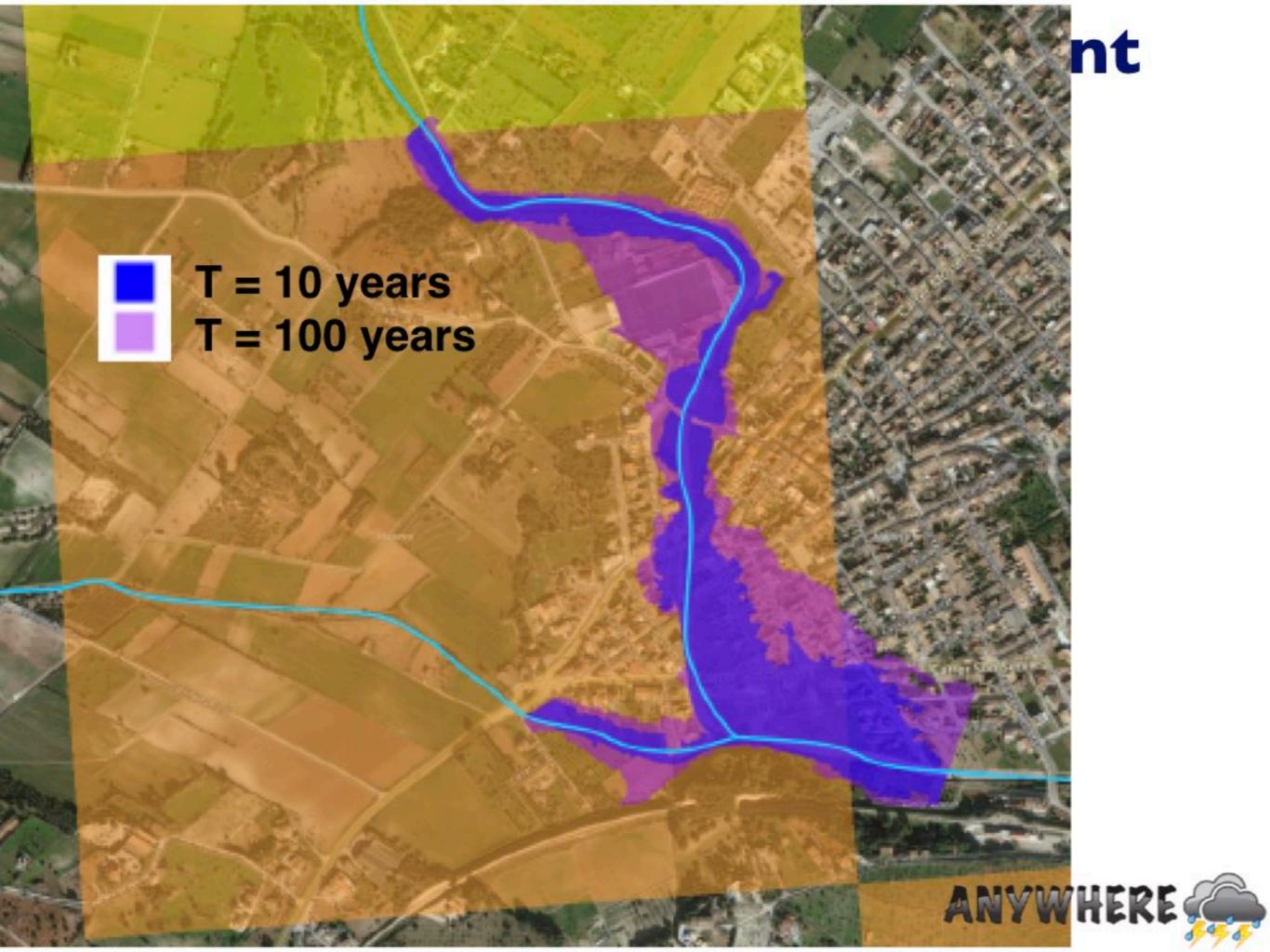


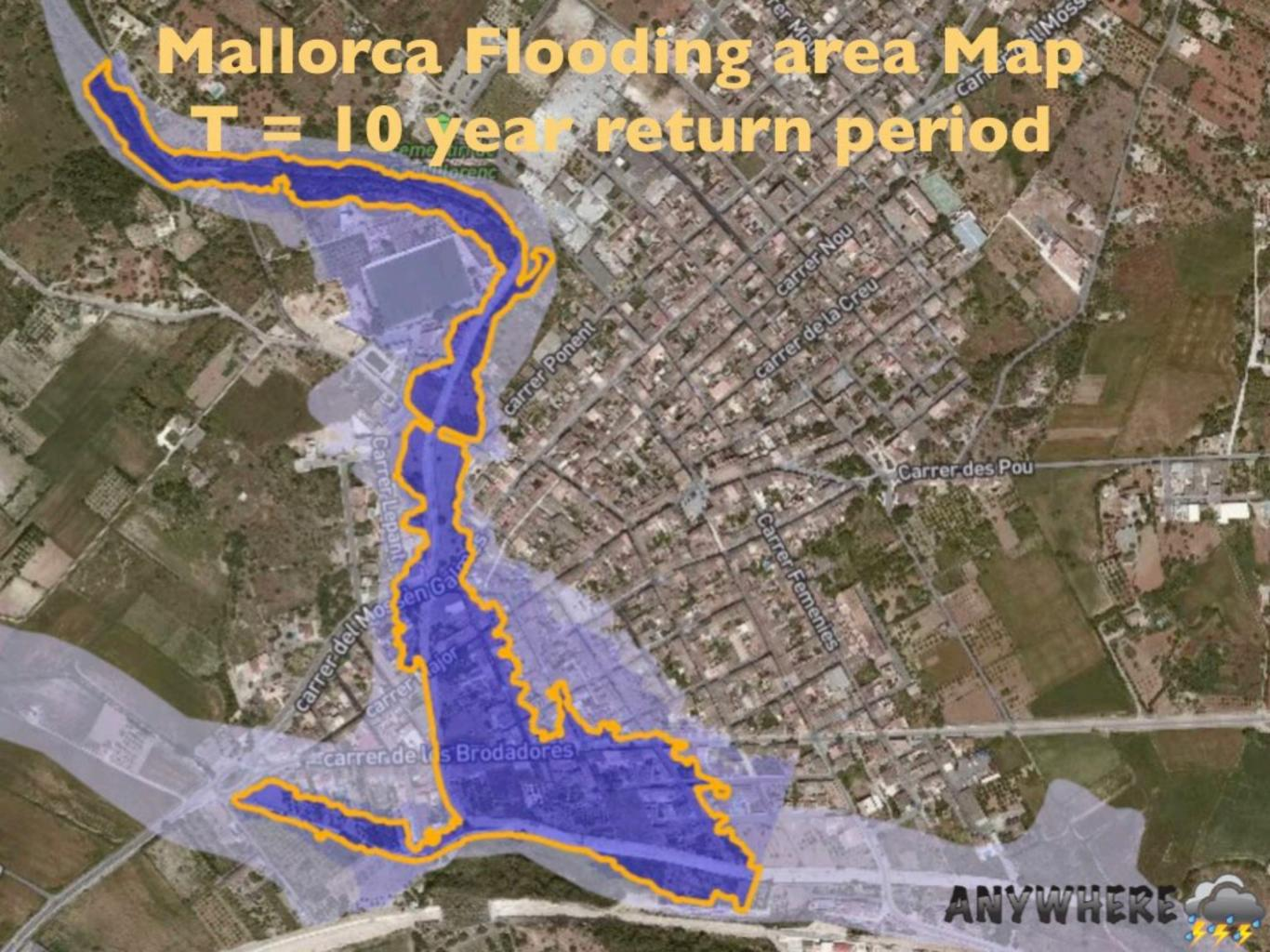
9 October 2018 Mallorca Event

















Is it good enough to support emergency management?

How it compares with a full hydrological model?



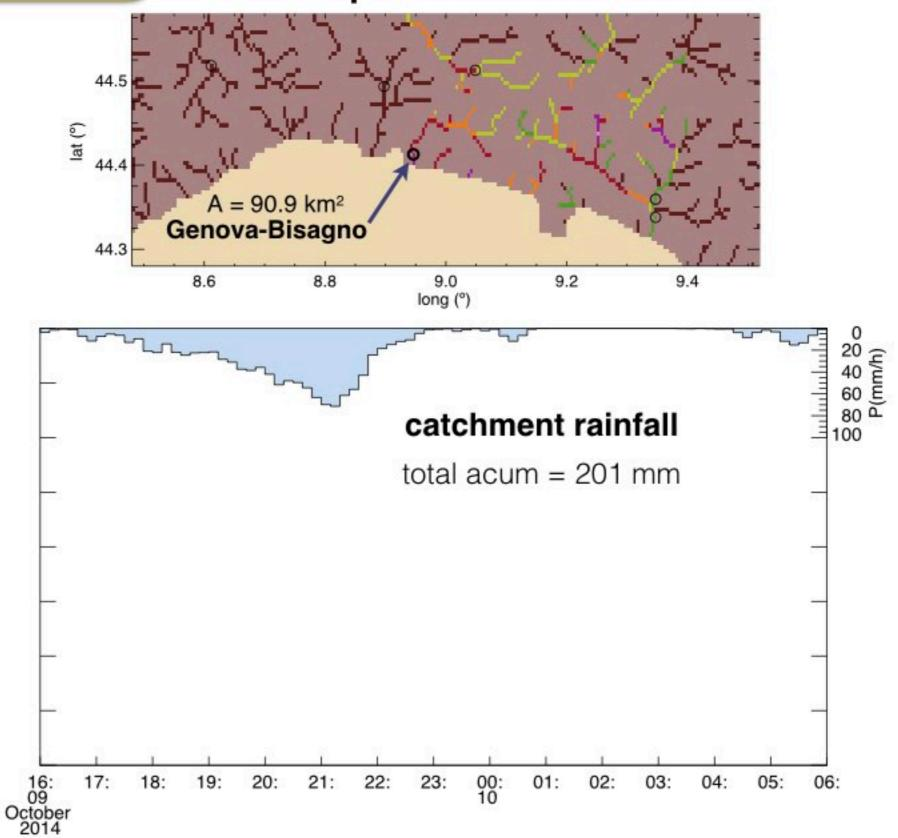
Genova (Italy) on 10th of October 2014



after > 300 mm of accumulated rain in few hours

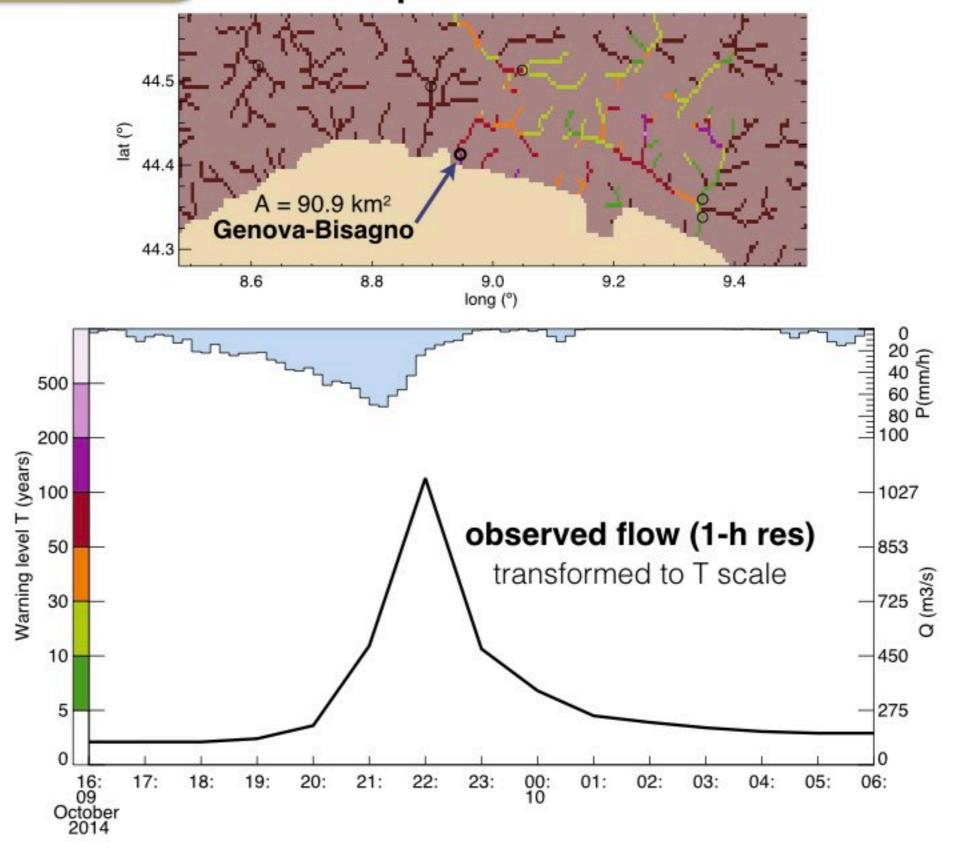
9th-10th October

Control points: time series

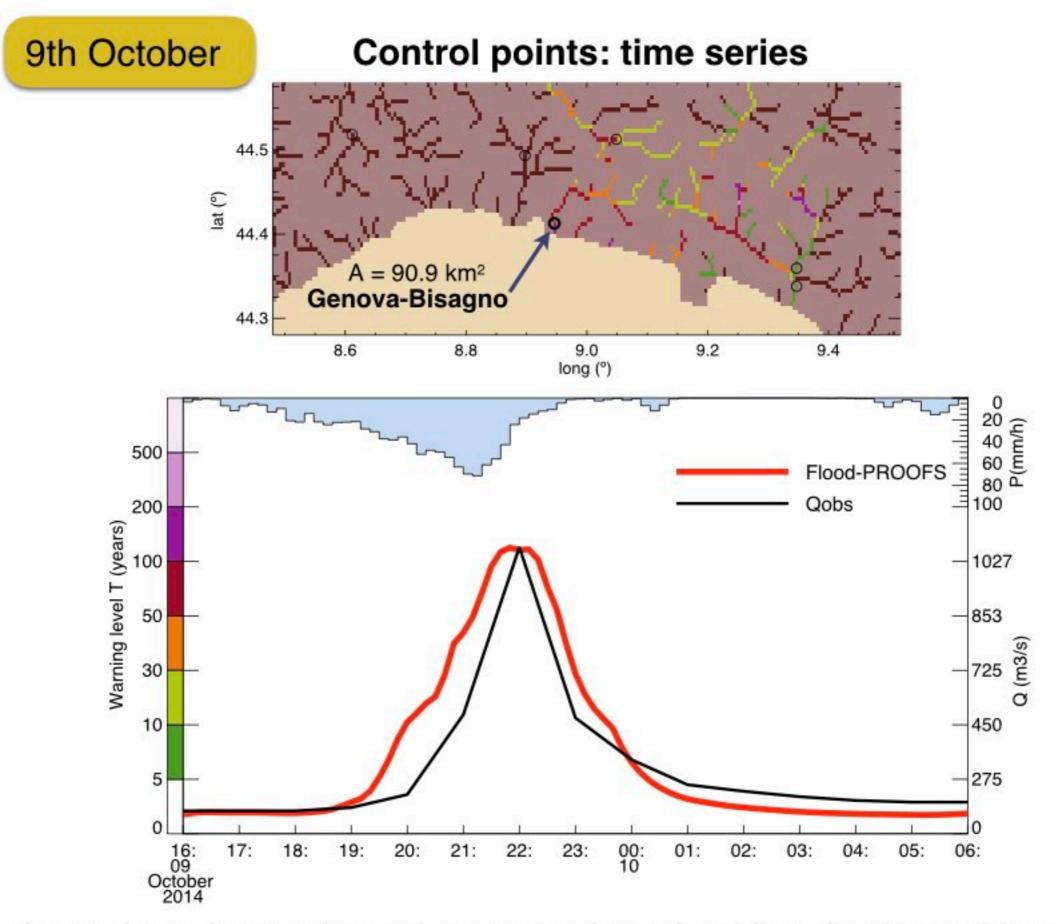


Comparison of two early warning systems for regional flash flood hazard forecasting. Journal of Hydrology, 572: 603-619. May 2019 9th-10th October

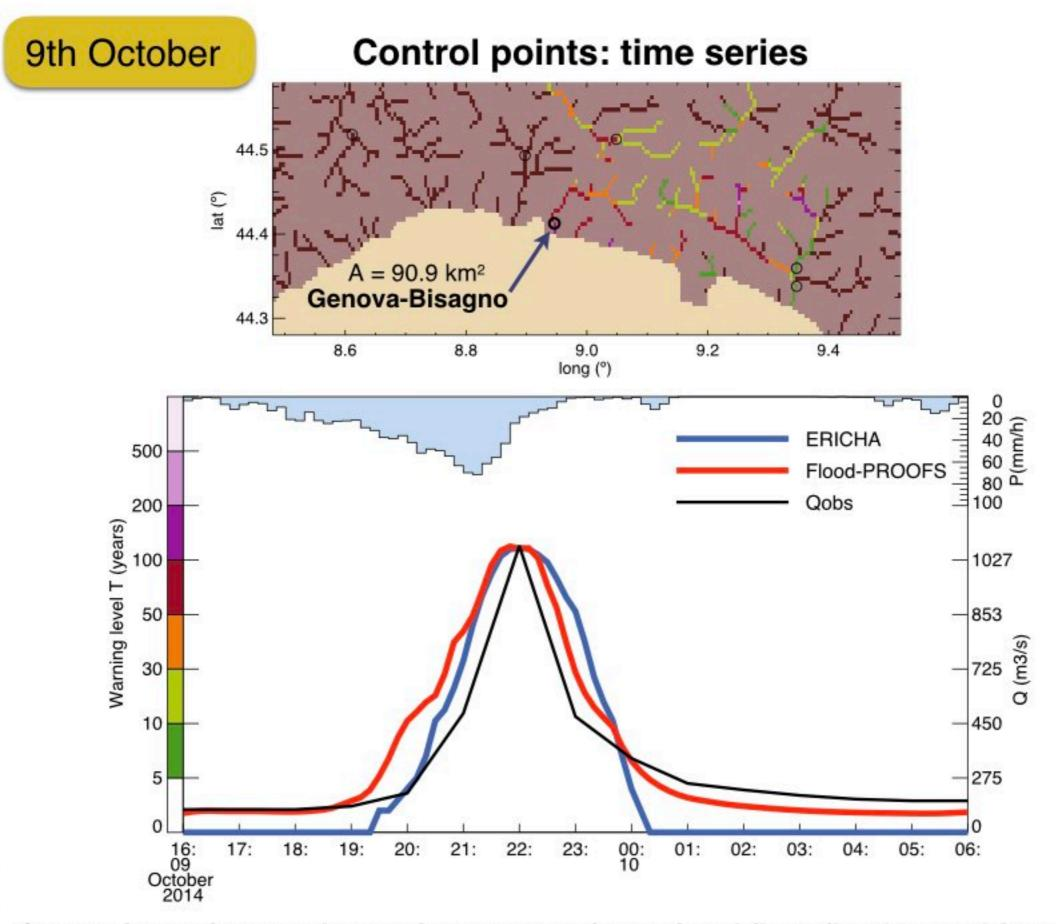
Control points: time series



Comparison of two early warning systems for regional flash flood hazard forecasting. Journal of Hydrology, 572: 603-619. May 2019



Comparison of two early warning systems for regional flash flood hazard forecasting. Journal of Hydrology, 572: 603-619. May 2019



Comparison of two early warning systems for regional flash flood hazard forecasting. Journal of Hydrology, 572: 603-619. May 2019